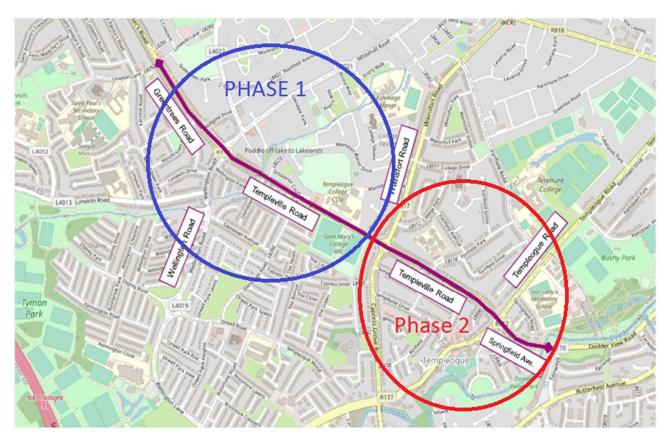




## **TEMPLEVILLE ROAD CYCLING ROUTE**



Templeville Road Cycling Route

• The Scheme will be split into 2 phases. • Phase 1 is between Limekiln Lane and Templeogue College • Phase 2 is between Templeogue College and Springfield Road,



Phase 1 (Limekiln Lane and Templeogue College)

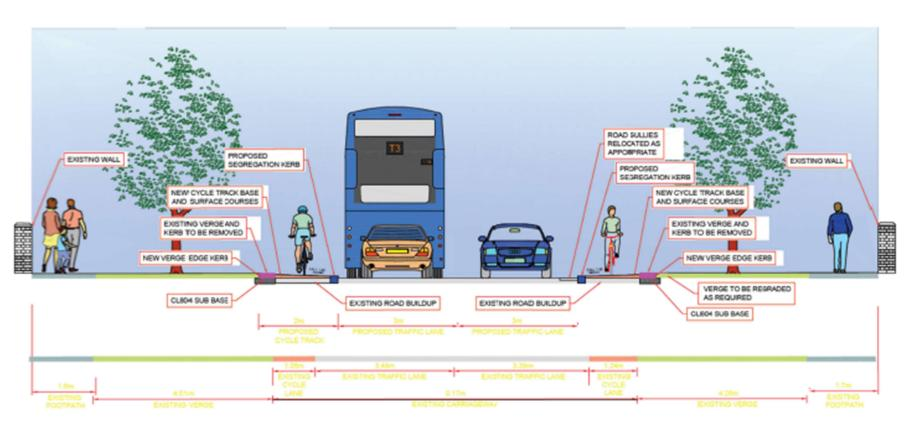
- 1.4km Route
- Off Road cycleway (raising the existing red coloured cycle lanes)
- Tightened corner radii at side roads (Mountdown Road, Millgate Drive and Grosvenor Court) which will promote lower operating speeds
- Glendown Avenue Junction will need road realignment due to the existing traffic filter light system
- Agreed improved entrance to Templeogue College which will enhance accessibility for cyclists and pedestrians



Google Street View Existing (Templeville Road)



Proposed view (Templeville Road)



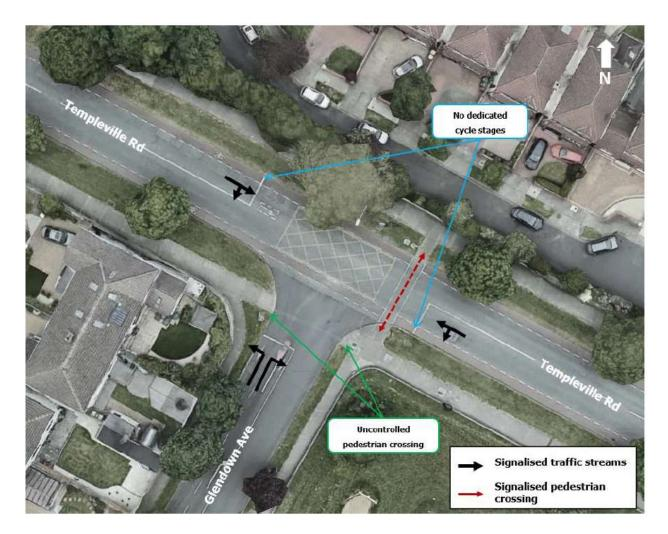
Proposed Cross Section of Templeville Road



After the upgrade on Cypress Grove Road



Tightened corner radii at side roads



Existing Glendown Road Junction



Proposed Glendown Avenue Junction upgrade